SPECIAL ROAD USE AGREEMENT CONTRACT

	THE STATE (TEVAC	ì			
	IIIE STATE (I IEAAS	} KNOW	ATT NOTITIN		TO
	COUNTY OF	UPSHUR	}		THESE PRESEN	15:
	~	. Alaul	- T • I			
	The undersigned		limber		, hereinafter	
•	referred to as F	irst Party, enters i	nto an agreement v	with Upshur C	ounty Commission	er of
	Precinct No.5	, Upshur County,	and in order to get	t material to m	arket it is necessary	/ to
	use a portion o	Upshur County 1	oads located in Pro	cinct No. 3,	over which	
	Commissioner	has jurisdiction ar	nd obligation to ma	intain in good	repair, and both pa	rties
	being aware of	possible damage	to said roads as a r	esult of haulin	g on and over same	,-
	enter into the I	llowing agreeme	nt:		1 9	
	£5 ⁴ +			:		
	First Party areas					
	rist ratty agree	s to use only that se	ction of (described e	exact route dire	ction and miles in ter	iths)
	14 mile		immon of	Hwy 15	<u>s, 6110 m</u>	ile
	- Un Weep	ng willow			<u> </u>	
		.)	_		• •	•
			2.		·. ·	
	First Party agre	es to use its vehic	les in such a manne	er as not to blo	ock or interfere with	L
	other traffic on	said road, so that	said road will be op	pen to travel b	y the public at all	
	times.				ter en la sta	
	-994 (* 1997) - 2004 (*	1 · · ·	_		•	
	, '		3.		•	
	First Party agre	es to grade, maint	ain and otherwise r	epair said roa	d, using its own	
	equipment, labo	r and materials, i	any needed, durin	g the duration	of time that First P	arty
	is nouting	<u>1095</u> fro	m lands location i	n Precince No.	3, Upshur County	7.
	J					
	First Party agree	to put said road	4.			
	commencement	of bauling one-ot	back into same co	ndition as it w	as prior to the	
	···	or nauting operat	ions on the part of	r irst Party.		
ł	•		6	i	,	
	First Party agree	S to POST DEPE	5. ספאאאוכיב אסאיז		nt of \$-0-, to Upshu	
	County Commis	sioner's Court to	insure performance	J in the amou	nt of \$-0-, to Upshu	r
	county commit		insure performança	e or agreemen	ί.	
	• •		6		•	
	Nothing herein	hall be construed	6. as a waiver by the	Commission	·	
	granted him by	Article 6716 V A	.C.S., but the right	Could institute	r of the authority	
	Commissioner h	v the terms of Ar	icle 6716 V A C 9		y granied the ly reserved by the 5	20
	Commissioner i	the event First P	arty fails to abide 1	by the condition	hy reserved by the $\frac{1}{2}$ ons above set for $\frac{1}{2}$	2017 FEB
				:	レジ	
	. •				ि <u>श</u> ≺	B E
	. *.					• × .
					1.	0
734 1530	0					
		I		•		
Z0/I0 35	DAG			57	E8089E06 TT:E	1 2102/81/3


	I · · · · ·			
			-	
•		: }		
	~			
Jul.	· Col			
First Part	Signaturo			
U				
Street or	Вох			
City, Stat	e and Zip Code	:	•	
		:		
Telephor	F			
Timber 1	ract / Property Owner	: [
	U.S. ALLAN	211	5121	
Issued by	Ain Setteller	Valid 2/3/7 tr	3 3 17	
5 ¹ 1.			STATES NOTED	
	t issued not to exceed 9	DAYS UNLESS OTH		
;;, '	opy of this permit must :		DETNIC TISED	
A C	Opy of this lering i most			
.	•	:		
,			BY	201
pr in s	that is		· • • • • • • • • • • • • • • • • • • •	
••••	· ·			TERRI COUNTY 2017 FFB 15
				·
	· ·			ED ROSS CLERI
			NTY, TX, DEPUTY	ED ROSS CLERK
			~ <i>*</i> c	
		· · ·	: † <u>.</u>	
-		;]		
		:		
19294		9768	1 10:13 889686 ET:0T	192/29/20
TDAT	9est7ele06	redmiT Arsl		Feb. 03.201
ł		8342	089806 11:81	2102/21/20

BRGE 03/03 BRGE J\ J BRGE 03/03

2.0

.

۶



11

Formal notice is hereby given that <u>Buffco Production Co.</u> proposes to bore a <u>gas</u> line within the right-of-way of County Road Cardinal as follows:


The location and description of the proposed line and appurtenances is more fully shown by three copies of drawings attached to this notice. The line will be constructed and maintained on the County right-of-way as directed by the County Engineer in accordance with current Upshur County specifications.

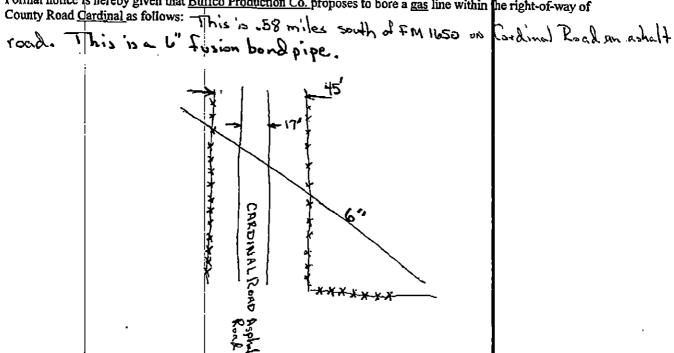
Construction of this line will begin on or after the _____ day of _____, 20_17 and will be completed within 90 days of the date of approval.

Firm Production By haires Title 2 margager Address 224 Longuiew, lexas 15606

NOTE: 1. This form to be submitted in duplicate for each proposed installation.

- 2. The permit shall be in effect until the utility line is removed from the right of way.
- 3. Inform the County Engineer if work is not completed within this time.





The location and description of the proposed line and appurtenances is more fully shown by three copies of drawings attached to this notice. The line will be constructed and maintained on the County right-of-way as directed by the County Engineer in accordance with current Upshur County specifications.

Construction of this line will begin on or after the _____ day of _____, 20<u>17</u> and will be completed within 90 days of the date of approval.

Finn **Buffco Production** By Farres Title and Manager Address Po Box 2243 Longuicus, Texas 75606

NOTE: 1. This form to be submitted in duplicate for each proposed installation.

- 2. The permit shall be in effect until the utility line is removed from the right of way
- 3. Inform the County Engineer if work is not completed within this time.

02/14/2017 11:11 9036808345		PAGE 03/07
۰ ۱]	
	APPROVAL	
TO:Buffco Production Co	DATEF	bruary 14, 2017
<u>PO Box 2243</u> Longview. TX 75606		
The Upshur County Commissioners	Court offers no objections to the location on the right-o	-way of your proposed
Gasline across <u>Cardinal</u> except as noted below:	Road as shown by accompanying drawings and notice of	ated <u>February 14, 2017</u> ,
N/A		
It is expressly understood that the Upshur Co	inty Commissioners Court does not purport, hereby, to	rant and right, claim, title, or
improve, relocate, widen, increase add to or a	s further understood that in the future should for any rea my manner change the structure of this right-of-way line	on Upshur County need to work,
moved under the direction of the Upshur Cou	nty Engineer and shall be relocated at the complete expe	nse of the owner. Upshur County
shall be notified a minimum of 48 hours prior	to the beginning of any work.	
	erformed in accordance with the County Engineer's ins	metions. The installation shall
not damage any part of the highway and adeq	uate provisions must be made to cause minimum inconv	enience to traffic and adjacent
property owners. Special specifications for p		
1. All ground lines are to be installed a minin	um of 36 inches below the flowline of the adjacent dra	nage or borrow ditch.
2. All excavations within the right-of-way an surplus material shall be removed from the right	i d not under surfacing shall be backfilled by tamping in (tht-of-way and the excavation finished flush with surrou	inch horizontal layers. All ading natural ground.
	der surfaced cross roads within the right-of-way shall b	
Supporting the load of roadbed and traffic and for its entire length. Inside diameter of casing	scess of 50 psi shall be enclosed in satisfactory casing may be of any type approved by the County Engineer a shall be so constructed that there will be no leakage of shall be at least 2 inches greater than the largest outsid	nd shall be capable of
Boupilings: (Encasement is not required on lin	es installed 48 inches or greater below flowline.)	animeter of currer pipe, joint of
5. All lines, where practicable, shall be locate	d to cross roadbed at approximately right angles thereto	No lines are to be installed
under or within 50 feet of either end of a bridg any culvert or within 10 feet of the closest poi submission of the closest poi	e unless approved by the County Engineer in writing.	No lines shall be placed inside
6. Parallel lines will be installed as near the ribetween the drainage ditch and roadbed unless	ght-of-way lines as is possible and no parallel line will 1 approved by the County Engineer in writing.	e installed in the roadbed or
	nce of 18 feet above the road surface at point of crossin	0
	•	
fillies, as well as all operating equipment and r	hed in such a manner that all excavated material be kep naterials. Do not use equipment or installation procedu	off the pavements at all
surface or surficture. The cost of any repairs to	road surfaces, roadbed, structures or other right-of-way	features as direct result of this
installation will be borne by the owner of this	ine.	
9: Barricades, warning signs, lights and flagm	en, when necessary, shall be provided by the contractor	nr owner One half of the
traveled portion of the road must be open to trathe current version of the Texas MUTCD.	iffic at all times. All traffic control shall be in accordan	ce with the requirements of
10. Utility company shall install adequate eros	on control measures for any excavation work being per	formed.
APPROVED:		
Road Administrator	APPROVED: Chaimerson, Unshur Co	nty Commissioners Court
		vised 11/30/10
Subject and the second second second		
Les allation with the start		

.

